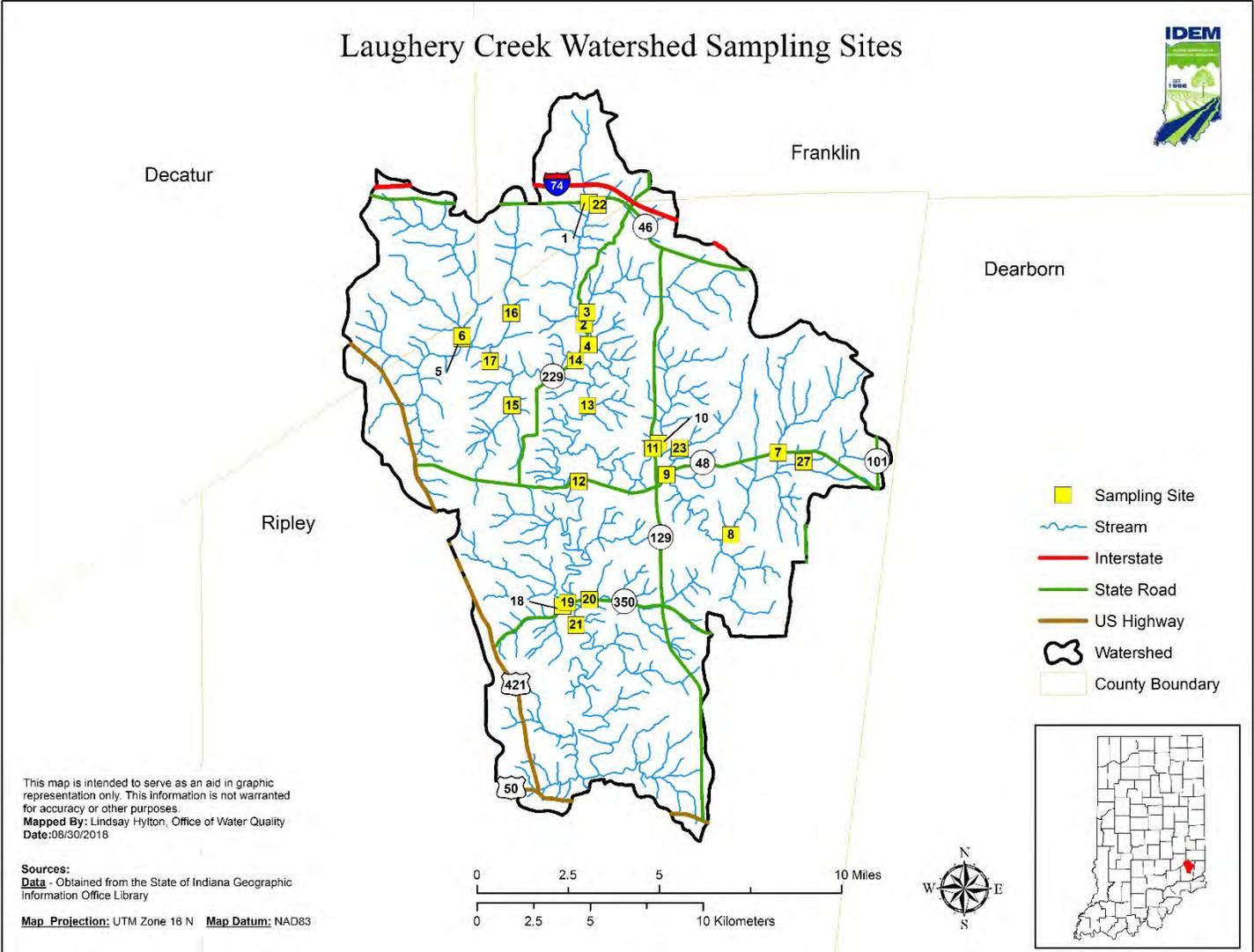


Laughery Creek Watershed TMDL Site Photos



- Numbers on map correspond to the last two digits of the site number.
Example: 19T-00**1**
- All photos are from Spring/Summer 2018

Site 19T-001
(OML-05-0020)
Little Laughery Creek at State Road 46

Downstream



Upstream




Site 19T-002
(OML-05-0021)
Little Laughery Creek at State Road 229

Downstream



Upstream



Site 19T-003
(OML-05-0022)
Bob's Creek at County Road 1300 N.

Downstream



Upstream




Site 19T-004
(OML-05-0023)

Little Laughery Creek at County Road 1250 N./Legion Rd.

Downstream



Upstream



Site 19T-005
(OML-05-0009)
Laughery Creek at County Road 250 W.

Downstream



Upstream



Site 19T-006
(OML-05-0024)
Tub Creek at County Road 250 W.

Downstream



Upstream



Site 19T-007
(OML-05-0025)
Ripley Creek at State Road 48

Downstream




Upstream



Site 19T-008
(OML-05-0026)
Ripley Creek at N. Old Milan Road

Downstream



Upstream




Site 19T-009
(OML-05-0027)
Ripley Creek at State Road 48

Downstream



Upstream




Site 19T-010
(OML-05-0028)

North Branch Ripley Creek at N. Adams Church Road

Downstream



Upstream




Site 19T-011
(OML-05-0029)
Ripley Creek at State Road 129

Downstream



Upstream



Site 19T-012
(OML-05-0030)
Laughery Creek at State Road 48

Downstream



Upstream



Site 19T-013
(OML-05-0031)
Laughery Creek at E. Salem Road

Downstream



Upstream



Site 19T-014
(OML060-0007)
Laughery Creek at State Road 229

Downstream



Upstream



Site 19T-015
(OML060-0005)

Tributary of Laughery Creek at County Road 1050 N.

Downstream



Upstream




Site 19T-016
(OML-05-0032)
Walnut Fork at County Road 1300 N.

Downstream



Upstream



Site 19T-017
(OML060-0006)
Laughery Creek at County Road 200 W.

Downstream



Upstream




Site 19T-018
(OML-05-0033)
Plum Creek at State Road 350

Downstream




Upstream



Site 19T-019
(XX)
Laughery Creek at State Road 350

Downstream




Upstream



Site 19T-020
(OML-05-0034)
Castators Creek at State Road 350

Downstream



Upstream



Site 19T-021
(OML-05-0012)
Laughery Creek at County Road 450 N.

Downstream



Upstream




Site 19T-022
(OML-05-0035)

Tributary of Little Laughery Creek at Huntersville Road

Downstream



Upstream



Site 19T-023
(OML-05-0036)

Tributary of Ripley Creek at County Road 950 N.

Downstream



Upstream



Site 19T-027
(OML-05-0040)

Tributary of Ripley Creek at N. Spades Rd./Country Rd. 700 E.

Downstream



Upstream

